

















Consultancy Service for the Development of an Inundation, Flooding and Landslide National Risk Profile, Strategic Framework and Action Plans for Disaster Risk Management for the Republic of Mauritius

Jaroslav Mysiak, team leader Euro-Mediteranean Center for Cliimate Change Capacity and validation workshop

Swami Vivekananda International Convention
Centre, Pailles, Mauritius, August 22-24, 2012

Climate risk analysis

The COSMO-CLM is a non hydrostatic regional climate model atmospheric prediction system, designed for up to centuries long simulations and spatial resolutions down to 1 km.

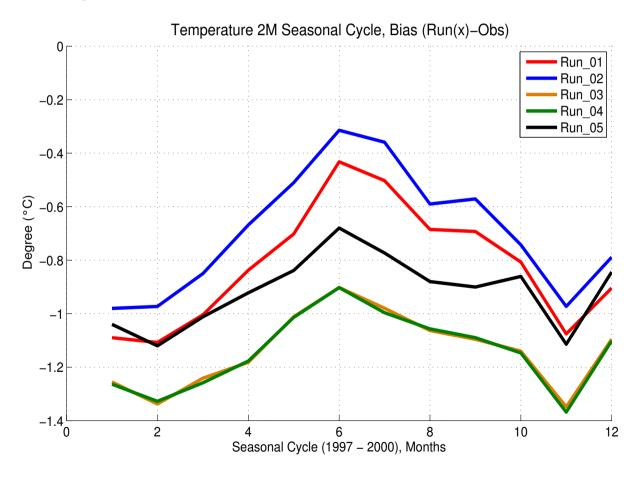
It is the only limited area numerical model system in Europe which has a range of applicability. Applied in more than 300 scientific projects for regional climate modelling.

Computational grid: 160 x 60 nodes; 40 levels, driving data: CMCC-MED (ECHAM5 T159)

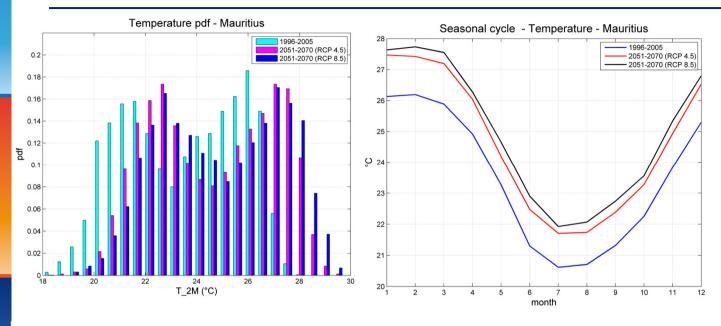
Climate projections have been performed by using the IPCC-RCP4.5 and RCP8.5 scenarios

Set up of the model

5 Different experiment have been performed to find the optimal configuration

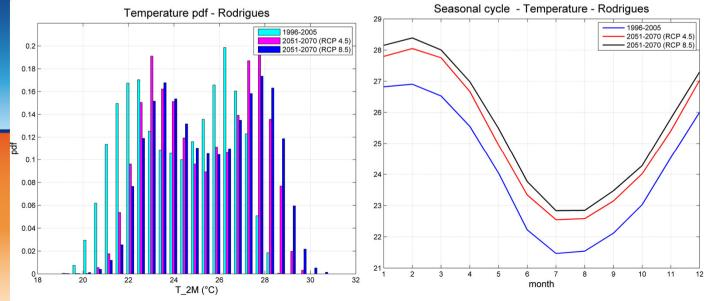


Main results - temperature



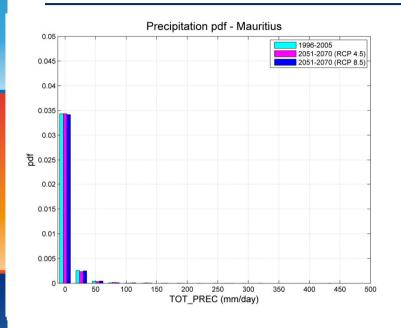
Increase of temperature in 2061-2070, compared to 1996-2005 for two RCP scenarios

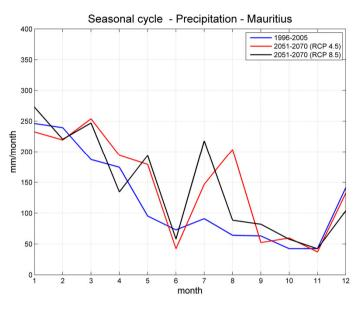
Temperature increase between 1 / 2 degree C every month.

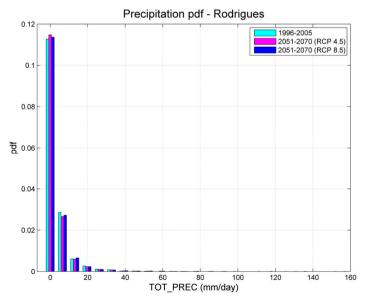


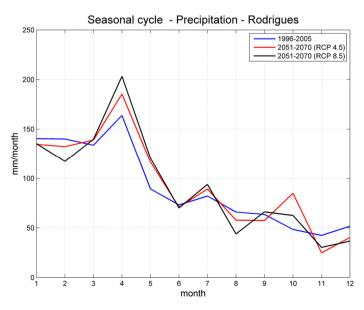
3

Main results - precipitation



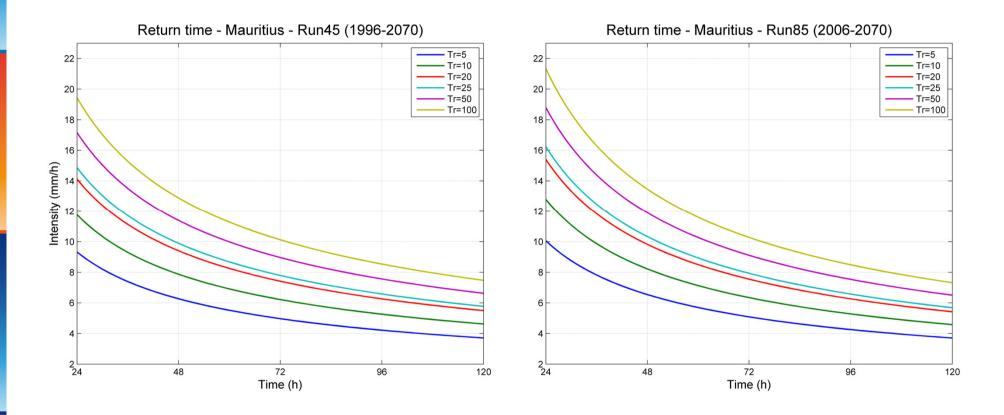






2PDF don't show a significant variation compared to present. The seasonal cycles of the precipitation show a different distribution, especially over Mauritius island and the period from June to October, for the monthly precipitation.

Rainfall Intensity-duration curves



Thank you for your attention







